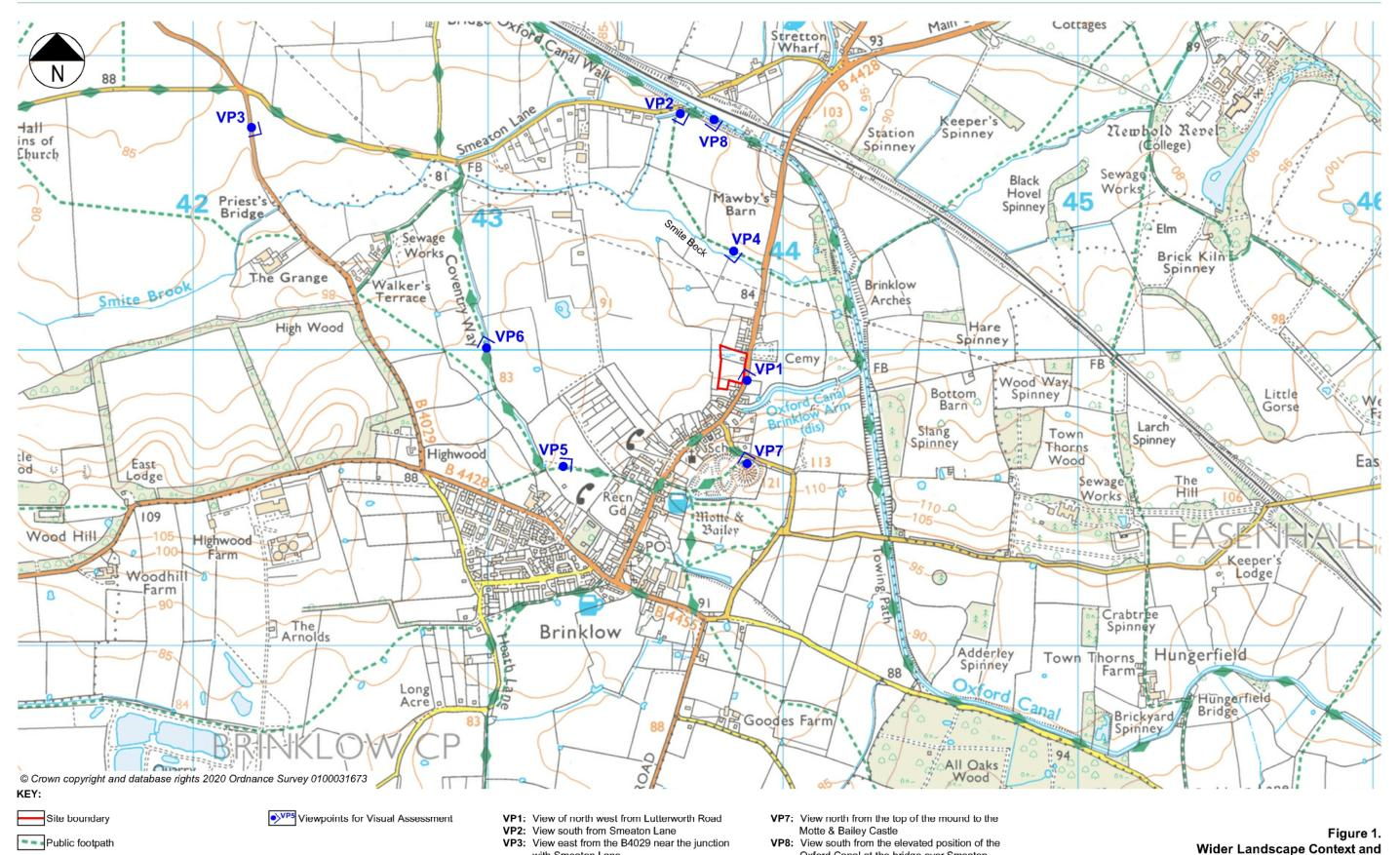
Brinklow, Warwickshire Landscape & Visual Appraisal



Oxford Canal at the bridge over Smeaton

Lane

with Smeaton Lane

of Coventry Way

VP4: View south from the PRoW along Smite Beck

**VP5:** View north east from PRoW to west of village

VP6: View along dense hedgeline on eastern edge

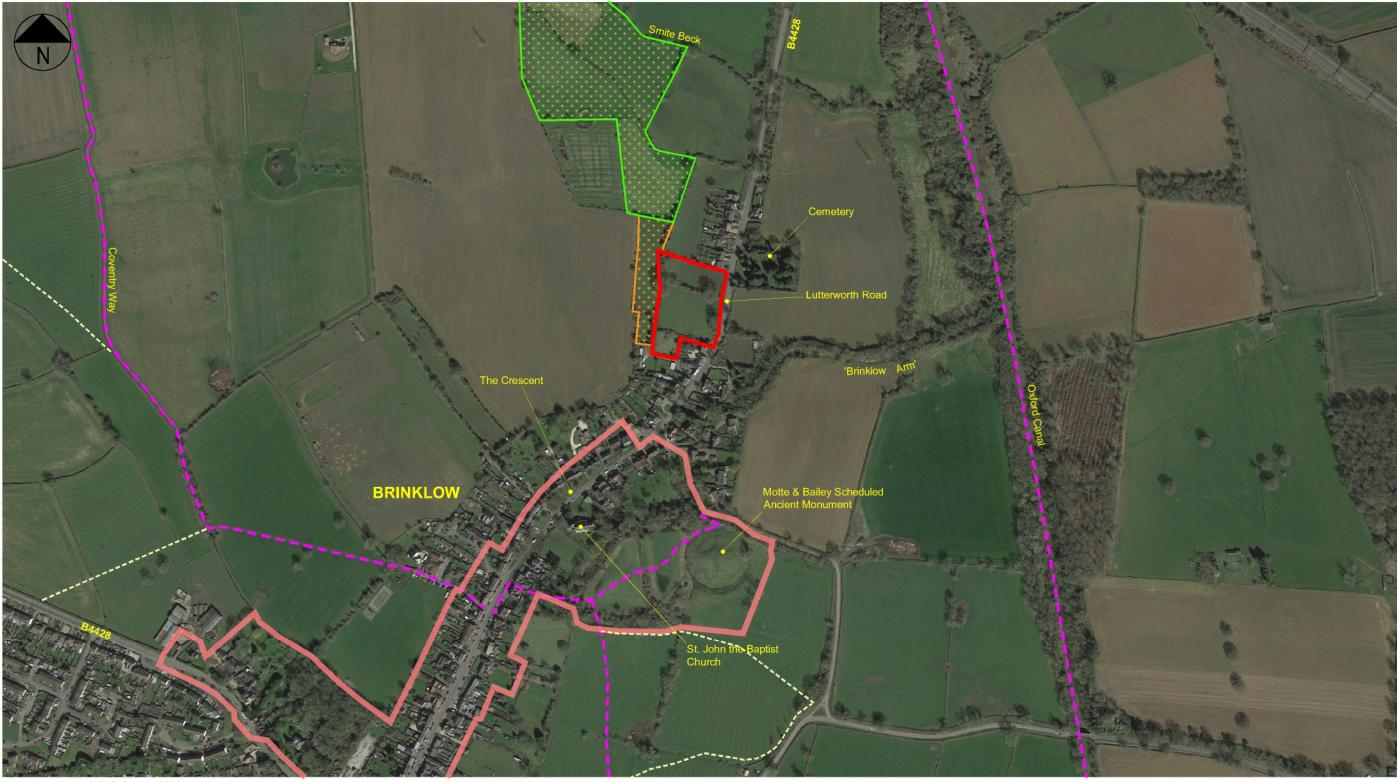
Recreational route (traffic free cycle route)

Bridleway

Glenkemp Ltd.

Scale 1:12,500

**Photographic Viewpoint Locations** 



Aerial Image copyright © Google 2020

KEY:

Site Boundary

Conservation Area

PRoW (Public footpath)

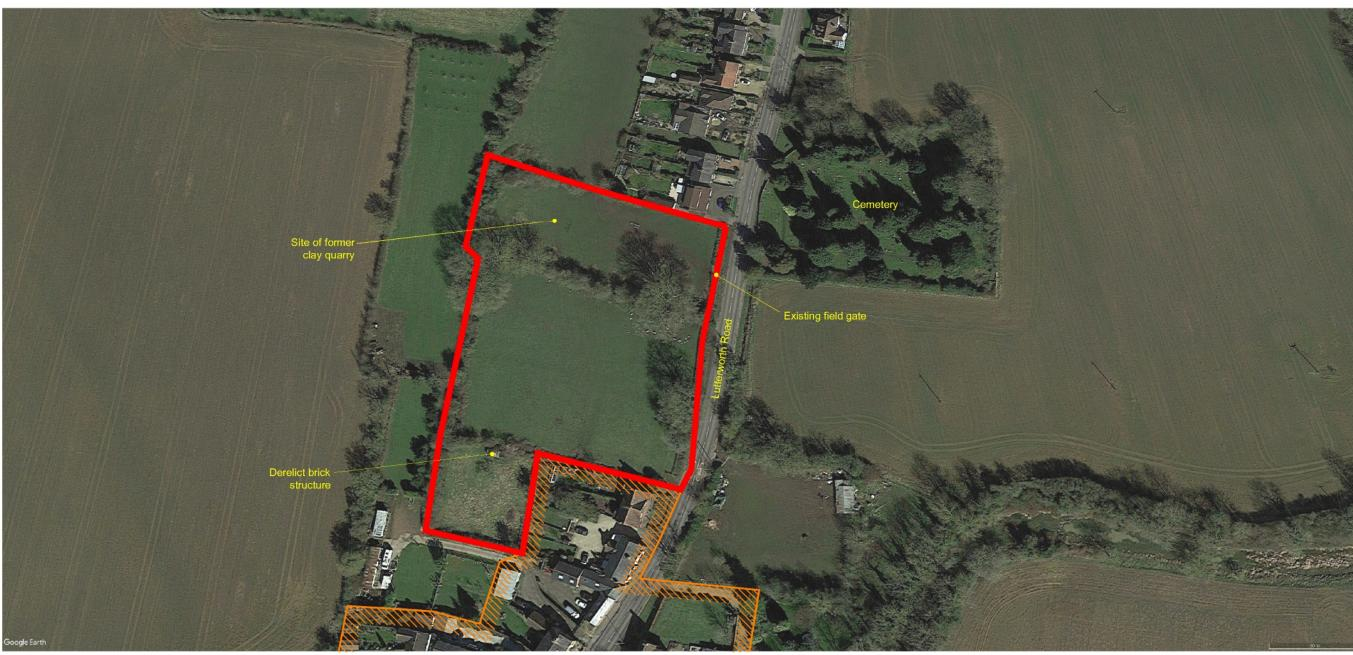
Local Wildlife Site (LWS)

PRoW (Recreational route)

Potential LWS

Figure 2. Baseline Landscape Scale 1:5,000





Aerial Image copyright © Google 2020

KEY:

Site Boundary

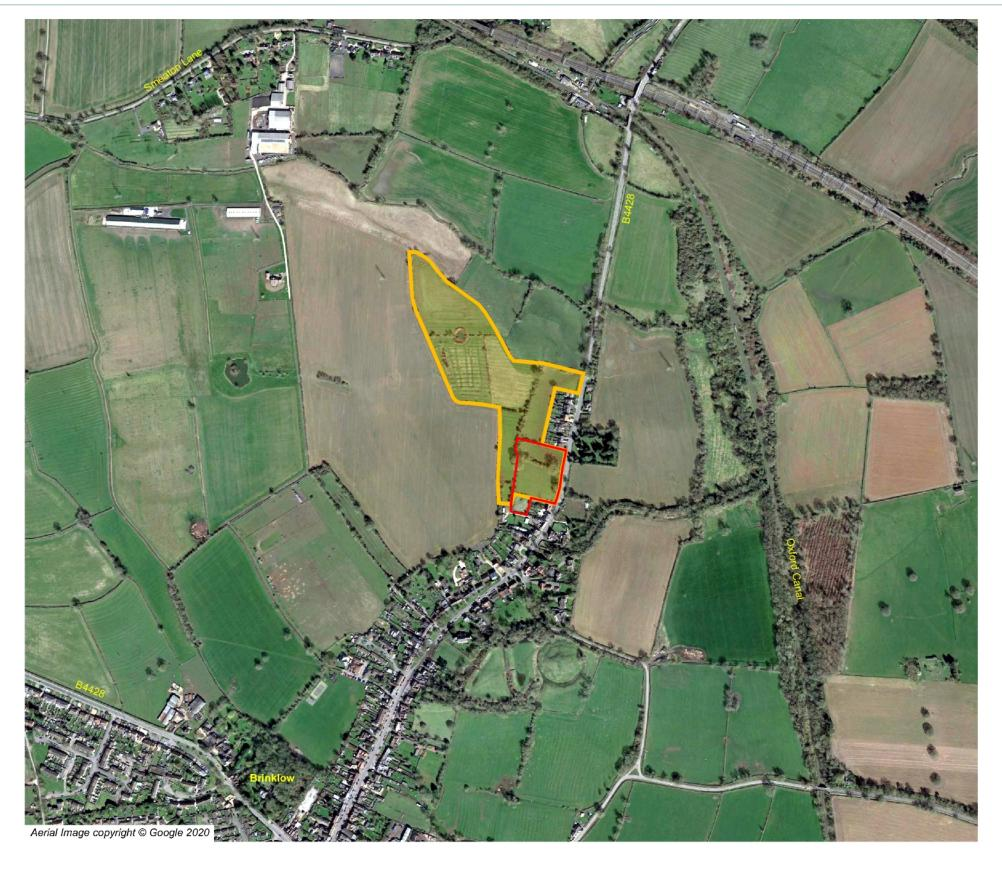
Settlement edge (Rugby Borough Local Plan)

Figure 3. Site & Immediate Environs

Scale 1:1,250







### KEY:

Proposed Development Site

Area BK\_07 as defined in the 'Landscape Assessment of the Borough of Rugby - Sensitivity and Condition Study', (2006)


Figure 5.
Plan identifying assessed
landscape zone BK\_07
Scale - 1:2500

#### Proposed development site



VP1 - View north west from Lutterworth Road

# Approx. location of proposed development site



VP2 - View south from Smeaton Lane

Glenkemp Ltd.

December 2020

### Proposed development site



VP3 - View east from the B4029 near the junction with Smeaton Lane

Approx. location of proposed development site



VP4 - View south from PRoW along Smite Beck

Figure 6ii. Photographs from VP3 & VP4

## Approx. location of proposed development site




VP5 - View north east from PRoW to west of village



VP6 - View along dense hedgeline on eastern edge of Coventry Way

Figure 6iii. Photographs from VP5 & VP6



VP7 - View north from the top of the mound to the Motte and Bailey Castle Scheduled Ancient Monument



VP8 - View south from the elevated position of the Oxford Canal at the bridge over Smeaton Lane

Figure 6iv. Photographs from VP7 & VP8